# **G.** References and Organizations/Persons Consulted

### **G.1** References

#### Introduction



Final EIR/EIS G-1 December 2006

http://www.ferc.gov/legal/maj-ord-reg/land-docs/order2003.asp. Accessed November 9, 2005.

Nguyen, Paul. 2006. Personal communication via email from Paul Nguyen, USDA NRCS, Lancaster Service Center, to Aubrey Mescher of Aspen Environmental Group. March 17.

- NEPDG (National Energy Policy Development Group), 2001. "Report of the National Energy Policy Development Group". May. [online]: http://www.whitehouse.gov/energy/. Accessed November 8, 2005.
- Nelson, Susan. 2005. Personal communication via email from Susan Nelson, Southern California Edison, to Jon Davidson, Aspen Environmental Group. December 7.
- NRCS (Natural Resources Conservation Service). 2006. "Farmland Protection Policy Act" [online]: http://www.nrcs.usda.gov/programs/fppa/. Accessed March 10.
- PressCom Photo. 2005. "Wind Farms in California". [online]: http://www.presscom.com/windfarms.shtml. Accessed July 26, 2005.
- SCE (Southern California Edison). 2004. Proponent's Environmental Assessment, Antelope Transmission Project, Segment 1 Volume 1. December 9.
- Stanfield, J. 2005. "FERC Limits Rolled-In Transmission Rates for California Wind Projects." *Power Week West*. July 11.
- Tehachapi Central. 2005. "Tehachapi Central.Com, Community Wind Energy". [online]: http://www.tehachapicentral.com/community\_wind001.html. Accessed July 26, 2005.
- USDA (United States Department of Agriculture) Forest Service. September, 2005. Final Environmental Impact Statement, Volume 2 (Appendices) Land Management Plans: Angeles National Forest, Cleveland National Forest, Los Padres National Forest, San Bernardino National Forest. [online]: http://www.fs.fed.us/r5/scfpr/projects/lmp/docs/feis-v2.pdf. Accessed February 2.
- 2006. Forest Service Handbook 1909.12 "Land Management Planning Handbook, Chapter 80 Wild and Scenic River Evaluation." [online]: http://www.fs.fed.us/im/directives/fsh/1909.12/1909.12 80.doc. February 6.
- USEPA (United States Environmental Protection Agency). 1998. Final Guidance for Incorporating Environmental Justice Concerns in EPA's NEPA Compliance Analysis. April.

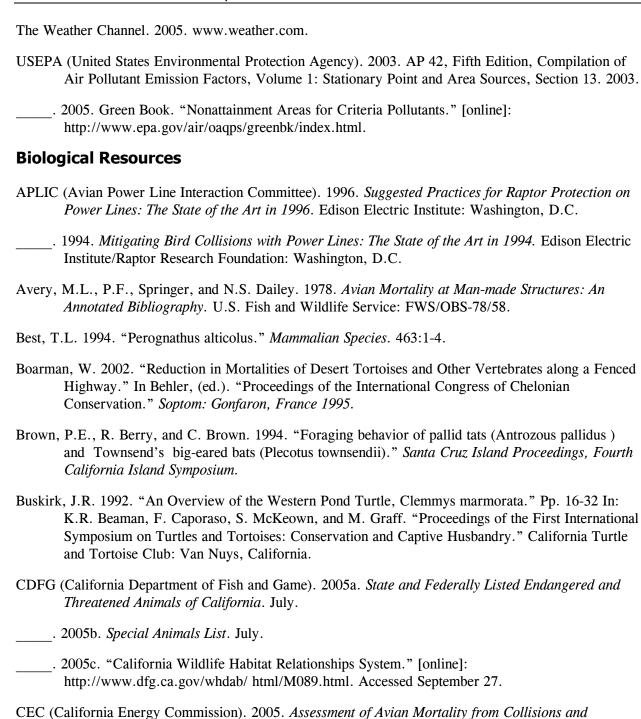
## **Project Description**

- CEQ (Council on Environmental Quality). 1997. Considering Cumulative Effects Under the National Environmental Policy Act. [online]: http://ceq.eh.doe.gov/Nepa/ccenepa/exec.pdf. Accessed January 30, 2006.
- City of Lancaster. 2005. Development Summary Report. January 2004 March 2005. Department of Community Development.
- City of Palmdale. 2005. Personal communication between Carolina Morgan of Aspen Environmental Group and Susan Koleda, Assistant Planner, City of Palmdale. August.
- City of Santa Clarita. 2005. Personal communication between Carolina Morgan of Aspen Environmental Group and Kai Luoma, Senior Planner, City of Santa Clarita Planning Department. August.
- Los Angeles County Regional Planning. 2005. E-mail communication between Carolina Morgan of Aspen Environmental Group and Hsiao-Ching Chen, Planner, Los Angeles County Regional Planning. August 11 and 15.

SCAG (Southern California Association of Governments). 2006. North Los Angeles County 1990 and 1997 Data. Provided by Javier Minjares, Information Services. June 2.
2004a. Regional Transportation Plan. Adopted April.
2004b. Regional Transportation Plan Growth Forecast. http://www.scag.ca.gov/forecast/index.htm. Adopted April.
SCE (Southern California Edison). 2005a. Responses to CPUC Data Request Re: PEA No. CPUC-SCE-1. March 8.
2005b. Responses to Information Request No. 3 for the Antelope-Pardee 500-kV Transmission Project, Application No. A.04-12-007. Set ED-SCE-03.
2004. Proponent's Environmental Assessment, Antelope Transmission Project, Segment 1. December 9.
USDA Forest Service. 2006. Schedule of Proposed Action 4/01/2006 to 6/30/2006 Angeles National Forest. April 1.
Air Quality
AVAQMD (Antelope Valley Air Quality Management District). 2002. California Environmental Quality Act (CEQA) and Federal Conformity Guidelines. May.
2004. Revised Draft AVAQMD 2004 Ozone Attainment Plan (State and Federal). March.
2005. List and Implementation Schedule for District Measures to Reduce PM Pursuant to Health & Safety Code §39614(d). Draft 2. June 6.
CARB (California Air Resources Board). 2002. California Ambient Air Quality Data 1980-2001. Data CD Number: PTSD-02-017-CD. December.
2005a. California Ambient Air Quality Data Statistics, Top 4 Summary. [online]: http://www.arb.ca.gov/adam/welcome.html. Accessed July 11 and September 15.
2005b. 2004 State Area Designations. [online]: http://www.arb.ca.gov/desig/adm/adm.htm. Accessed September 16.
2006. Ambient Air Quality Standards. [online]: http://www.arb.ca.gov/aqs/aaqs2.pdf. February.
FAA (Federal Aviation Agency). 2001. FAEED Database.
SCAQMD (South Coast Air Quality Management District). 1993. CEQA Air Quality Handbook.
2006. Air Quality Analysis Handbook. [online]: http://www.aqmd.gov/ceqa/hdbk.html. Accessed February, 2006.
2006a. Air Quality Plans. http://www.aqmd.gov/aqmp/AQMPintro.htm. Accessed January 2006.
SCE (Southern California Edison). 2004. Proponent's Environmental Assessment for the Antelope Transmission Project, Segment 1, December.
2005. Responses to CPUC Data Request Set ED-SCE-03, Responses to Questions AQ-01 through AQ-09.

Final EIR/EIS G-3 December 2006

Electrocutions. Staff Report: June.



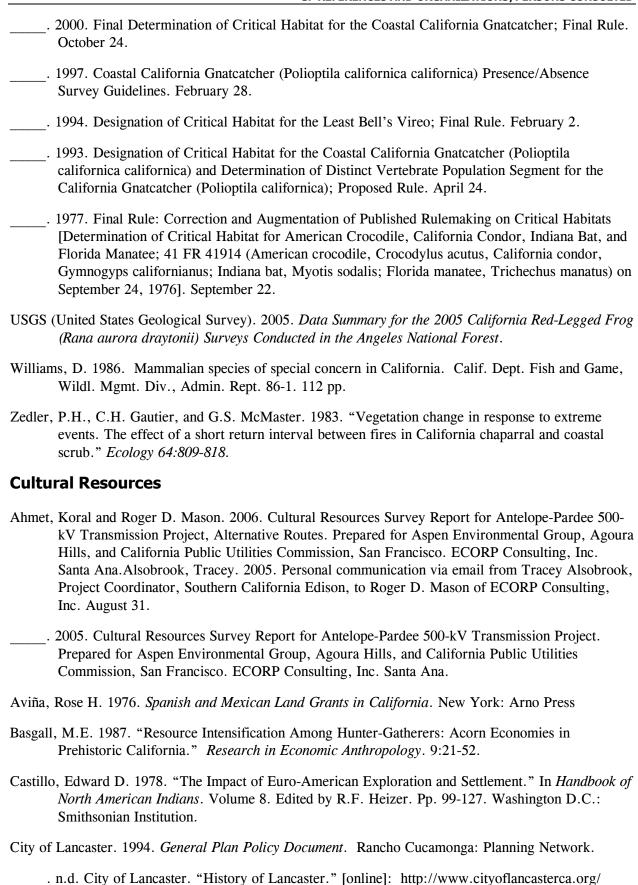
- \_\_\_\_\_. 2004. A Roadmap for PIER Research on Biological Issues of Siting and Managing Transmission Line Rights-Of-Way. Staff Report: April.
- Chambers Group, Inc. 2004a. "Results of Focused Wildlife Surveys Conducted at Various LADPW Debris Basins, Debris Retaining Inlets and Soft-Bottom Channels in Los Angeles County, California." Prepared for Los Angeles Department of Public Works: Flood Maintenance Division. September.

- \_\_\_\_\_. 2004b. "Results of Coastal California Gnatcatcher Surveys conducted at the Soledad Canyon Sand and Mining Project in Unincorporated Los Angeles County, California." August.
- City of Lancaster. 1994. General Plan Policy Document, City of Lancaster, California. Amended October 3.
- City of Santa Clarita. 1991. City of Santa Clarita General Plan. Adopted June 26.
- Constantine, D.G. 1998. "Range Extensions of Ten Species of Bats in California." *Southern California Academy of Sciences*. 97(2):49-75.
- County of Los Angeles. 1993. County of Los Angeles General Plan. Adopted in January.
- . 1986. Antelope Valley Areawide General Plan. Adopted December 4.
- CNDDB (California Natural Diversity Database). 2005. Rarefind 3 [2003 computer program]. July 2005 update. Sacramento (CA): State of California, the Resources Agency, Department of Fish and Game. 1 CD Rom. Accompanied by: 1 user's guide. System requirements: 386 or higher series PC, with 560K free DOS memory; 100MB free space on hard disk drive; MS-DOS version 5.0 or higher, Windows 3.1, or Windows 95.
- CNPS (California Native Plant Society). 2005. "Inventory of Rare and Endangered Plants," v6-04c. [online]: http://www.cnps.org/inventory. Accessed between June and August.
- Farris, Rick. 2005. Personal communication via phone call from Christine Tischer, Senior Wildlife Biologist, ECORP Consulting, Inc., to Rick Farris, Ventura Field Office Biologist, USFWS, May 2005, and letter dated September 29, 2005 from Rick Farris to Christine Tischer.
- Hunt, L.E. 2006. Personal communication via phone call from Larry Hunt, Consulting Herbatologist, to Chris Huntley, Senior Biologist, Aspen Environmental Group. March 17.
- Mackness, Michael D. 2004. Proponent's Environmental Assessment Antelope Transmission Project, Segment 1. December 9.
- MBA (Michael Brandman Associates). 1991. "Phase I Report for San Francisquito Canyon Significant Ecological Area No. 19." December 11.
- Noon, B. R., and K. S. McKelvey. 1992. "Stability Properties of the Spotted Owl Metapopulation in Southern California." In J. Verner, K. S. McKelvey, B. R. Noon, R. J. Gutiérrez, G. I. G. Jr., & T.W. Beck (Eds.), "The California Spotted Owl: A Technical Assessment of its Current Status" (Vol. General Technical Report, PSW-GTR-133, pp. 187-206): USDA Forest Service, Pacific Southwest Research Station.
- Olendorff, R. R., A. D. Miller, and R. N. Lehman. 1981. "Suggested Practices for Raptor Protection on Power Lines The State-of-the-Art in 1981." *Raptor Research Report No. 4*.
- Prigge, B., O. Chadwick, and C. Conel. 1993. "Biological Assessment for the Slender-horned Spineflower on the Proposed Gentry Companies Bee Canyon Mobile Home Park." Raptor Research Foundation, Inc. St. Paul, Minnesota. Unpublished report by Environmental Management Services, La Cañada, California.
- Rathburn, G.B., M.R. Jennings, T.G. Murphey, and N.R. Siepel. 1993. "Status and Ecology of Sensitive Aquatic Vertebrates in Lower San Simeon and Pico Creeks, San Luis Obisbo County,

Final EIR/EIS G-5 December 2006

- California." Unpublished report, National Ecology Research Center, Piedras Blancas Research Station, San Simeon, California, under Cooperative Agreement (14-16-0009-91-1909).
- Sawyer, John O. and Todd Keeler-Wolf. 1995. "A Manual of California Vegetation". *California Native Plant Society: Sacramento, CA*.
- Sue, Teresa. 2005. Personal communication during informal consultation meeting between Teresa Sue, Angeles National Forest Biologist, Chris Huntley (Aspen Environmental), and Christine Tischer (ECORP Consulting, Inc). December 29, 2005.
- Sweet, S. S. 1992. "Ecology and Status of the Arroyo Toad (Bufo microscaphus californicus) on the Los Padres National Forest of Southern California, with Management Recommendations." Report to United States Department of Agriculture, Forest Service, Los Padres National Forest, Goleta, California. 198 pp.
- Taylor, Dean Wm., PhD. 2002. "Endangered Plant Survey for Selected Southern California Edison Transmission Line Segments Los Angeles County and Kern County, California"
- USDA Forest Service (United States Department of Agriculture). 2005. Final Environmental Impact Statement, Volume 2 (Appendices) Land Management Plans: Angeles National Forest, Cleveland National Forest, Los Padres National Forest, San Bernardino National Forest. [online]: http://www.fs.fed.us/r5/scfpr/projects/lmp/docs/feis-v2.pdf. Accessed February 2.
   \_\_\_\_\_\_. 2001. Pacific Southwest Region Regional Forester's Sensitive Species List. [online]: http://www.fs.fed.us/r5/projects/sensitive-species/sensitive-animals.html. Accessed August 6.
- . 1987. Angeles National Forest Land and Resources Management Plan. Pacific Southwest Region.
- USFWS (United States Fish and Wildlife Service). 2005a. Final Designation of Critical Habitat for the Arroyo Toad (Bufo californicus). April 13.
- \_\_\_\_\_. 2005b. Revised Proposed Designation of Critical Habitat for the California Red-legged Frog (Rana \_aurora draytonii); Proposed Rule. November 3.
- \_\_\_\_\_. 2005c. Proposed Designation of Critical Habitat for the Southern California Distinct Vertebrate Population Segment of the Mountain Yellow-legged Frog (Rana muscosa). September 13.
- . 2005d. Final Rule to Designate Critical Habitat for the Santa Ana Sucker (Catostomus santaanae). February 17.
- \_\_\_\_\_. 2005e. Designation of Critical Habitat for the Southwestern Willow Flycatcher (Empidonax traillii extimus); Final Rule. October 19.
- \_\_\_\_\_. 2005f. "Species accounts." [online]
  http://www.fws.gov/species/species\_accounts/bio\_cond.html.
- 2004. Proposed Designation of Critical Habitat for Brodiaea filifolia (thread-leaved brodiaea).

  December 8.
- . 2001b. Final Determination of Critical Habitat for the California Red-Legged Frog; Final Rule. March 13.
- . 2001c. "California Condor Found Dead After Apparent Collision with Power Line" [online] http://www.fws.gov/pacific/news/2001/2001-89.htm. Accessed November 28, 2005.



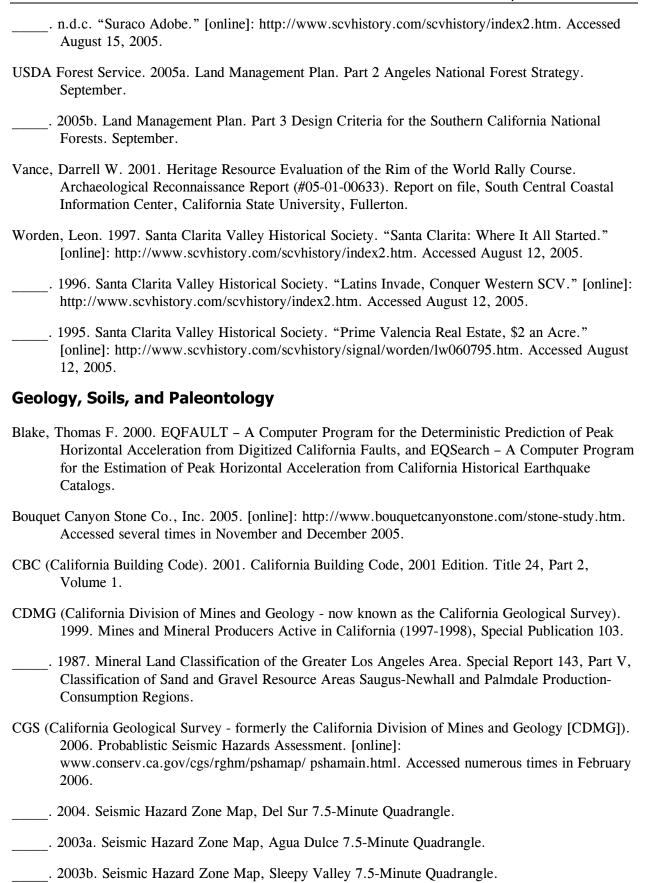
/city.history.php. Accessed August 19, 2005.

- City of Santa Clarita. 1991. General Plan.
- Cochem, Grace. 2005. Personal communication in person from Grace Cochem, Resident of Cochem Ranch, Lancaster, California to Koral Ahmet, Archaeological Field Director, ECORP Consulting, Inc. August 11.
- County of Los Angeles. 2004. "General Plan Update." [online]: http://planning.co.la.ca.us/gpupdate/images/Shaping2025 XXIX no logo page11.pdf. Accessed August 22, 2005.
- DataQuick (DataQuick Information Systems). 2005. "Property Profile for 11000 Johnson Road, Lancaster, California." [online]: http://ww3.dataquick.com. Accessed August 30.
- Dumke, Glenn S. 1944. The Boom of the Eighties in Southern California. San Marino: Huntington Library.
- Earle, David D., Judy McKeehan, and Roger D. Mason. 1995. "Cultural Resources Overview of the Little Rock Watershed, Angeles National Forest, California." Irvine: Chambers Group, Inc.
- First Amended Regional Programmatic Agreement Among the U.S.D.A. Forest Service, Pacific

  Southwest Region California State Historic Preservation Officer, and Advisory Council on

  Historic Preservation Regarding the Process for Compliance With Section 106 of the National

  Historic Preservation Act for Undertakings on the National Forests of the Pacific Southwest
  Region.
- Gardner, Jill K. and Hubert Switalski. 2005. "Phase I Archaeological and Paleontological Assessment of the Tehachapi Wind Power Transmission System Project for Southern California Edison, Kern and Los Angeles Counties, California." Bakersfield: Center for Archaeological Research.
- Johnson, John and David E. Earle. 1990. "Tatavium Geography and Ethnohistory." *Journal of California and Great Basin Anthropology*. 12:191-214.
- King, C.D. and T.C. Blackburn. 1978. "Tatavium." In: *Handbook of North American Indians*. Volume 8. Edited by R.F. Heizer. Pp. 535-537. Washington D.C.: Smithsonian Institution.
- LADWP (City of Los Angeles Department of Water and Power). n.d. "The Story of the Los Angeles Aqueduct." [online]: http://wsoweb.ladwp.com/Aqueduct/historyofla/index.htm. Accessed August 18, 2005.
- McIntyre, Michael. 2006. Review Comments Regarding the Cultural Resources Report for the Antelope-Pardee 500-kV Transmission Project. Angeles National Forest, Arcadia.
- Palmdale Library. n.d. Palmdale City Library. "Palmdale History." [online]: www.palmdalelibrary.org/history/part2.shtml. Accessed August 19, 2005.
- Rock, Carol. 1994. Santa Clarita Valley Historical Society. "Big Screen, Big Valley." [online] www.scvhistory.com/scvhistory/index2.htm. Accessed August 16, 2005.
- SCVHS. (Santa Clara Valley Historical Society). n.d.a.. "Newhall Ranch house." [online]: http://www.scvhs.org/ranch.htm. Accessed August 15, 2005.
- \_\_\_\_\_. n.d.b. "John Haskell Homestead." [online]: http://www.scvhistory.com/scvhistory/index2.htm. Accessed August 15, 2005.



Final EIR/EIS G-9 December 2006

. 2003c. Seismic Hazard Zone Report for the Agua Dulce 7.5-Minute Quadrangle, Los Angeles County, California. Seismic Hazard Zone Report 085.
. 2003d. Seismic Hazard Zone Report for the Sleepy valley 7.5-Minute quadrangle, Los Angeles County, California. Seismic Hazard Zone Report 106.
2002. Revised Probabilistic Seismic Hazard Assessment California Fault Parameters.
2000. Digital Images of Official Maps of Alquist-Priolo Earthquake Fault Zones of California, Southern Region, DMG CD 2000-003.
1999. Fault Rupture Hazard Zones in California, CGS Special Publication #42.
. 1998a. Seismic Hazard Evaluation of the Mint Canyon 7.5-Minute Quadrangle, Loa Angeles County, California. Open-File Report 98-09.
1998b. Seismic Hazard Zone Map, Newhall Quadrangle.
. 1997. Seismic Hazard Evaluation of the Newhall 7.5-Minute Quadrangle, Los Angeles County, California. Open-File Report 97-11.
1996. Probabilistic Seismic Hazard Assessment for the State of California, DMG Open File Report 96-08.
1994. Fault Activity Map of California and Adjacent Areas, with Locations and Ages of Recent Volcanic Eruptions. Scale 1:750,000. Complied by Charles W. Jennings. Geologic Data Map No. 6.
1969. Geologic Map of California, Los Angeles Sheet, Scale 1:250,000.
Delorme. 1999. 3-D TopoQuads, California South. Three-dimensional topographic computer mapping software.
Dibblee, T.W. Jr. 2002. Geologic Map of the Lake Hughes and Del Sur Quadrangles, published by the Dibblee Geological Foundation.
1997a. Geologic Map of the Green Valley Quadrangle, published by the Dibblee Geological Foundation.
1997b. Geologic Map of the Sleepy Valley and Ritter Ridge Quadrangle, published by the Dibblee Geological Foundation.
1996a. Geologic Map of the Agua Dulce Quadrangle, published by the Dibblee Geological Foundation.
1996b. Geologic Map of the Newhall Quadrangle, published by the Dibblee Geological Foundation.
1996c. Geologic Map of the Mint Canyon Quadrangle, published by the Dibblee Geological Foundation.
DOGGR (Division of Oil, Gas, and Geothermal Resources). 2005. review of District 2 website, accessed November 2005. http://www.consrv.ca.gov/DOG/maps/old_indexes/d2_index_map.htm
. 2002. Oil and Gas Map 252.

- Graham, W.E. and R.J. Pike, 1998. Elevation maps of the San Francisco Bay Region, California: A digital database text file.
- Hurlburt PhD., Grant. 2004. Vertebrate Paleontological Resources in the Antelope Transmission

  Project Study Area, provided in the Proponent's Environmental Assessment (PEA) Antelope

  Transmission Project, Segment 1, filed by Southern California Edison Company December 9,

  2004. Volume 3, Appendix E.
- Lillegraven, J. A. 1973. Terrestrial Eocene vertebrates from San Diego County, California. In A. Ross and R. J. Dowlen, eds., Studies on the geology and geologic hazards of the greater San Diego area, California.
- NEIC (National Earthquake Information Center). 2005. [online]: http://wwwneic.cr.usgs.gov/neis/epic/epic.html. Accessed November 2005.
- NRCS (National Resources Conservation Service). 2006. Official Soils Series Descriptions. [online]: http://soils.usda.gov/technical/classification/osd/index.html. Accessed numerous times in February 2006
- \_\_\_\_\_. 1980. Soil Survey of the Angeles National Forest Area, California. Soil Survey Geographic (SSURGO) database.
- \_\_\_\_\_. 1970. Soil Survey of Antelope Valley Area, California. Soil Survey Geographic (SSURGO) database.
- Norris, R.M., and R.W. Webb. 1990. Geology of California, 2nd Edition. John Wiley & Sons, Inc.
- SCEDC (Southern California Earthquake Data Center). 2005a. Faults of Southern California, Southern Region. [online]: http://www.data.scec.org/faults/sofault.html. Accessed numerous times in November and December 2005.
- . 2005b. Historic Earthquakes of Southern California. [online]: http://www.data.scec.org/clickmap.html. Accessed numerous times in November and December 2005.
- Topozada, T.R., and D.L. Parke, 1982. Areas Damaged by California Earthquakes, 1900 1949, CDMG Open File Report 82-17.
- Topozada, T.R., D.L. Parke, and C.T. Higgings. 1978. Seismicity of California 1900 1931, CDMG Open File Report 135.
- Topozada, T.R., C.R. Real, and D.L. Parke, 1981. Preparation of Isoseismal Maps and summaries of reported effects for pre-1900 California Earthquakes, CDMG Open File Report 81-11.
- <u>University of California Museum of Paleontology (UCMP) Online Database. 2006. [online]:</u> <a href="http://bscit.berkeley.edu/ucmp/">http://bscit.berkeley.edu/ucmp/</a>. Accessed several times in July 2006.
- Youd, T. L. and D.M. Perkins. 1978. Mapping Liquefaction Induced Ground Failure Potential, in the Proceedings of the American Society of Civil Engineers, Journal of the Geotechnical Engineering Division.

Final EIR/EIS G-11 December 2006

## **Public Health and Safety**

- DTSC (California Department of Toxic Substances Control). 2005. Brownfields databases. [online]: http://www.dtsc.ca.gov/SiteCleanup/Brownfields/index.html. Accessed August 2005.
- Enertech (Enertech Consultants). 1985. AC Field Exposure Study: Human Exposure to 60 Hz Electric Fields. EPRI EA-3993.
- EPRI (Electric Power Research Institute). 1985. Evaluation and the Effects of Electric Fields on Implanted Cardiac Pacemakers, EA-3917.
- \_\_\_\_\_. 1979. The Effects of 60 Hz Electric and Magnetic Fields on Implanted Cardiac Pacemakers, EA-1174.
- Gauger, J. R. 1985. Household Appliance Magnetic Field Survey. Institute of Electrical and Electronics Engineers. Vol. PAS-104, No. 9:2436-44.
- Institute of Electrical and Electronics Engineers, Radio Noise Subcommittee. 1971. Radio Noise Design Guide for High-Voltage Transmission Lines, 70TP631-PWR.
- IRPA/INIRC (Non-Ionizing Radiation Committee of the International Radiation Protection Association). 1998. Interim Guidelines on Limits of Exposure to 50/60 Hz Electric and Magnetic Fields. Health Physics. April.
- LACFD (Los Angeles County Fire Department). 2005. Health Hazardous Materials Division. [online]: http://www.lacofd.org/hhazmat.htm. Accessed August 2005.
- Morgan, M.G. 1991. 60 Hz Electric and Magnetic Fields: An Overview of the Issues. Carnegie Mellon University.
- Public Utilities Commission of Texas.1992. Health Effects of Exposure to Power Line Frequency Electric and Magnetic Fields.
- SCE (Southern California Edison). 2004a. Report of Geotechnical Investigation, Southern California Edison Company, Antelope Substation, Antelope, California. September 9.
- . 2004b. Application of Southern California Edison Company (U-338E) For a Certificate of Public Convenience and Necessity to Construct the Antelope-Pardee Transmission Project. December 9.
- \_\_\_\_\_. 2003. Report of Geotechnical Investigation, Southern California Edison Company, Pardee Substation, Valencia, California. October 6.
- Severson et al. 1988. Acute "Nonlymphocytic Leukemia and Residential Exposure to Power Frequency Magnetic Fields." American Journal of Epidemiology.
- Silva et al. 1988. "Power Frequency Magnetic Fields in the Home." Institute of Electrical and Electronics Engineers, No. 88 WM 101-8.
- SWRCB (California State Water Resources Control Board). 2005. Geotracker online database: http://geotracker.swrcb.ca.gov/. Accessed August 2005.
- USEPA (United States Environmental Protection Agency). 2005. CERCLIS Database Search. [online]: http://cfpub.epa.gov/supercpad/cursites. Accessed August 2005.

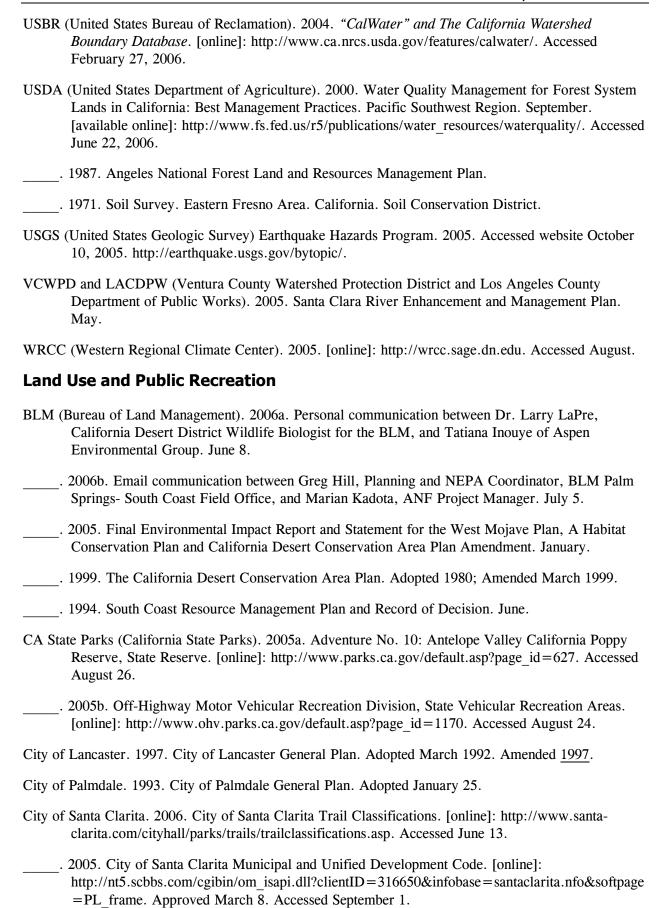
Wertheimer, N., and Leeper, E. 1979. Electrical Wiring Configurations and Childhood Cancer. American Journal of Epidemiology.
WHO (World Health Organization). 2001. Fact Sheet No. 263, Electromagnetic Fields and Public Health, Extremely Low Frequency Fields and Cancer. October.
1987. Environmental Health Criteria 69. Magnetic Fields.
1984. Environmental Health Criteria 35. Extremely Low Frequency Fields.
Forest Management Activities
CDF (California Department of Forestry and Fire Protection). 2006. Personal communication via telephone from Mark Derosier, Captain, Fire Prevention Bureau, to Jacob Hawkins, Aspen Environmental Group. March 4.
2005. California Department of Forestry and Fire Protection Website. [online]: http://osfm.fire.ca.gov/regulations.html. Accessed September 5.
City of Lancaster. 1994. City of Lancaster Plan for Public Health and Safety. Amended October 3.
City of Palmdale. 1993. City of Palmdale General Plan Safety Element. Adopted January 25.
City of Santa Clarita. 2001. <i>City of Santa Clarita Safety Element</i> . Submitted by City of Santa Clarita, October 23.
County of Los Angeles. 1996. Los Angeles County Fire Code. [online]: http://ordlink.com/cgi-bin/hilite.pl/codes/ lacounty/DATA/TITLE32/FIRE_CODE.html. Accessed September 5.
1990a. <i>Hazard Reduction in Los Angeles County</i> . Technical Appendix to the Safety Element of the Los Angeles County General Plan. Volume 1. Department of Regional Planning. December
1990b. Los Angeles County General Plan Safety Element. Adopted by the Board of Supervisors, County of Los Angeles, December 6, 1990.
National Fire Plan. 2005. National Fire Plan Internet Website. [online]: http://www.fireplan.gov/overview/ whatis.html. Accessed September 5.
National Wildfire Coordinating Group. 2006. "Incident Response Pocket Guide." [online] http://www.nwcg.gov/pms/pubs/nfes1077/nfes1077.pdf. Accessed May 2006.
OSFM. 2001. Office of the State Fire Marshal. "Powerline Fire Prevention Field Guide." [online] http://osfm.fire.ca.gov/pdf/fireengineering/powerline/Power%20Line%20Fire%20Prevention%20Field%20Guide%20MED%20RES.pdf. Accessed May 2006.
USDA Forest Service. 2005a. Land Management Plan, Part 1 Southern California National Forests Vision. Adopted September.
2005b. Land Management Plan, Part 2 Angeles National Forest. Adopted September.
2005c. Land Management Plan, Part 3 Design Criteria for the Southern California National Forests. Adopted September.

Final EIR/EIS G-13 December 2006

- USDA Forest Service. 2006. Personal communication via telephone from John Thomas, Forest Fuels Officer, Santa Clara/Mojave Rivers Ranger District, District Office to Jacob Hawkins, Aspen Environmental Group. March 3.
- . 1987. Angeles National Forest Land and Resources Management Plan.

## **Hydrology and Water Quality**

- Briggs, Mark. 1996. Riparian Ecosystem Recovery in Arid Lands. The University of Arizona Press.
- CSUS (California State University Sacramento). 2006. Office of Water Programs. "Water Quality Planning Tool." [online]: http://www.water-programs.com/wqpt/SelectByHSA.asp. Accessed June 8, 2006
- DWR (Department of Water Resources). 2006. Hydrologic Region South Coast: Sana Clara River Valley Groundwater Basin. California's Groundwater Bulletin 118, Updated January 20. [online]:
  - http://www.dpla2.water.ca.gov/publications/groundwater/bulletin118/basins/pdfs\_desc/4-4.07.pdf. Accessed March 17, 2006.
- \_\_\_\_\_. 2004. South Lahontan Hydrologic Region: Antelope Valley Groundwater Basin. California's Groundwater Bulletin 118, Updated February 27. [online]: http://www.dpla2.water.ca.gov/publications/groundwater/bulletin118/basins/pdfs\_desc/6-44.pdf. Accessed March 17, 2006.
- . 2003. California's Groundwater Bulletin 118, Updated 2003.
- FEMA (Federal Emergency Management Agency). 2005. [online]: http://www.fema.gov. Accessed October 10.
- FSCR (Friends of the Santa Clara River), 2005. [online]: http://www.fscr.org/. Accessed March 1, 2006.
- IWMC (California Interagency Watershed Mapping Committee). 2004. "CalWater Frequently Asked Questions FAQs." [online]: http://cain.nbii.gov/calwater/calwfaq.html. Accessed June 8, 2006.
- LARWQCB (Los Angeles Regional Water Quality Control Board). 2004. Water Quality Control Plan for the Los Angeles Region (Basin Plan). Triennial Review.
- \_\_\_\_\_. 2003. Santa Clara River. Total Maximum Daily Loads for Nitrogen Compounds. Staff Report. June.
- LRWQCB (Lahontan Regional Water Quality Control Board). 2003. Lahontan Basin Plan.
- SCE (Southern California Edison). 2004. Proponent's Environmental Assessment Antelope Transmission Project, Segment 1. December 9.
- SDLAC (Sanitation District of Los Angeles County). 2005. Draft Palmdale Water Reclamation Plan. 2025 Facilities Plan and Environmental Impact Report. April
- SWRCB (State Water Resources Control Board). 2006. NPDES General Permit for Storm Water Discharges Associated with Construction Activity, Water Quality Order 99-08-DWQ. [online]: www.waterboards.ca.gov/stormwtr/docs/finalconstpermit.pdf. Accessed March 1, 2006.

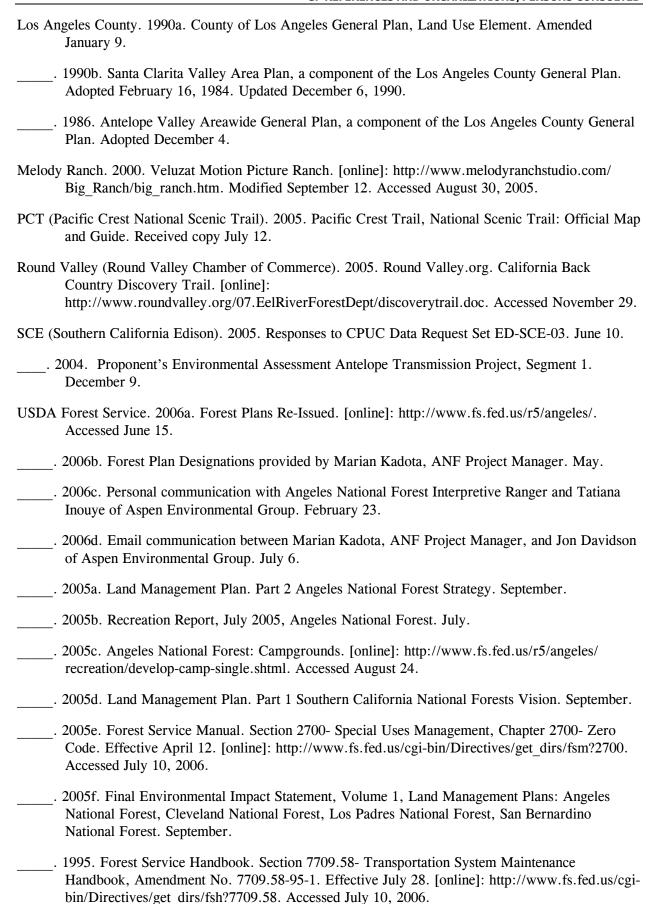


Final EIR/EIS G-15 December 2006

2003. "City of Santa Clarita Trails" Brochure. April.
2002. Significant Ridgelines Map for the City of Santa Clarita. Revised December 2002. [online]: http://www.santa-clarita.com/cityhall/admin/technology/gis/products5.asp. Accessed September 1, 2005.
1991a. City of Santa Clarita General Plan, Land Use Element. Amended June 25.
1991b. City of Santa Clarita General Plan, Community Design Element. Amended June 25.
1991c. City of Santa Clarita General Plan, Parks and Recreation Element. Amended June 25.
CEQ (Council on Environmental Quality). 1986. Memorandum: Questions and Answers About NEPA Regulations ("40 Questions"). Response 23c. 46 Fed.Reg. 18026, March 23, 1981. As amended 51 Fed Reg. 15618, April 25.
DOC (California Department of Conservation). 2006. Personal communication via email and telephone with Patrick Hennessy, Research Analyst, California Department of Conservation, Division of Land Resource Protection, and Tatiana Inouye of Aspen Environmental Group. February 27 and 28.
. 2005a. Personal communication via email and telephone with Patrick Hennessy, Research Analyst, California Department of Conservation, Division of Land Resource Protection, and Aubrey Mescher of Aspen Environmental Group. August 24.
. 2005b. Personal communication via telephone with James Nordstrom, Research Analyst, California Department of Conservation, Division of Land Resource Protection, and Aubrey Mescher of Aspen Environmental Group. August 23.
. 2005c. "Farmland Mapping and Monitoring Program Map Categories, Criteria and Uses: Important Farmland Categories." [online]: http://www.consrv.ca.gov/DLRP/fmmp/mccu/map_categories.htm. Accessed August 25.
2005d. "Farmland Mapping and Monitoring Program." [online]: http://www.consrv.ca.gov/DLRP/fmmp/index.htm. Accessed September 1.
2005e. "Farmland Mapping and Monitoring Program Map Categories, Criteria and Uses: Data Uses and Users." [on-line]: http://www.consrv.ca.gov/DLRP/fmmp/mccu/data_use.htm. Accessed August 25.
2005f. "Williamson Act: Questions and Answers" Fact Sheet. Modified August 19. [online]: http://www.conservation.ca.gov/dlrp/lca/. Accessed September 1.
2004. A Guide to the Farmland Mapping and Monitoring Program. [online]: http://www.consrv.ca.gov/DLRP/fmmp/stats_reports/index.htm. Accessed September 1.
LA County Parks (County of Los Angeles Department of Parks and Recreation). 2006. Natural Areas: Vasquez Rocks Natural Area Park. [on-line]: http://parks.co.la.ca.us/vasquez_narea.html. Accessed February 28.
LA Daily News (Los Angeles Daily News). 2005. Ritter fight in works: Delaware company attempts to

December 2006 G-16 Final EIR/EIS

foreclose open-space land. Staff Writer Karen Maeshiro. February 6.



Final EIR/EIS G-17 December 2006

1992. Forest Service Manual. Title 2700- Special Uses Management, Region 5 Supplement No. 2700-92-8. Effective November 18. [online]: http://www.fs.fed.us/im/directives/field/r5/fsm/2700/2723-2728.html. Accessed July 10, 2006.
1980. Pacific Crest Trail Management Plan: Angeles National Forest. September.
Williams, Chuck. 2006. Personal communication between Chuck Williams, Transmission Engineer for R.W. Beck, and Jon Davidson of Aspen Environmental Group. June 6.
Noise
Aspen (Aspen Environmental Group). 2005. Land Use Inventory Site Visit. Conducted by Aspen Environmental Group on July 12.
OPR (California Governor's Office of Planning and Research). 2003. State of California General Plan Guidelines. Appendix A, Guidelines for the Preparation and Content of the Noise Element. October.
FTA (Federal Transit Administration). 1995. Transit Noise and Vibration Impact Assessment. Final Report, April.
Google. 2006. Google Maps. Accessed online (http://maps.google.com/), March 2.
Lancaster. 2005. City of Lancaster Municipal Code, Title 8, Chapter 8.24. [online]: http://municipalcodes.lexisnexis.com/codes/lancaster. Accessed August 22.
1994. General Plan Policy Document, City of Lancaster Plan for Public Health and Safety, page III-14. Amended October, 3.
Los Angeles County. 2005. Los Angeles County Municipal Code, Title 12 Environmental Protection, Chapter 12.08 Noise Control. [online]: http://municipalcodes.lexisnexis.com/codes/lacounty. Accessed August 22.
1990. Santa Clarita Valley Area Plan, Comprehensive Update Adopted by the Board of Supervisors on February 16.
1974. Los Angeles County General Plan, Noise Element.
Santa Clarita. 2005. City of Santa Clarita Municipal Code, Title 11 Public Peace and Welfare, Chapter 11.44 Noise Limits. [online]: http://nt5.scbbs.com/cgibin/om_isapi.dll?clientID=272491& infobase=santaclarita.nfo&softpage=PL_frame. Accessed August 23.
SCE (Southern California Edison). 2005. Responses to CPUC Data Request Set ED-SCE-03, Responses to Questions NOI-01, NOI-03, and NOI-6, June 10.
2004. Proponent's Environmental Assessment for the Antelope Transmission Project, Segment 1 December 9.
USDA (United States Department of Agriculture). 2005. Angeles National Forest Land Management Plan, Part 2, Angeles National Forest Strategy. September.
1987. Angeles National Forest Land and Resources Management Plan.

- USEPA (United States Environmental Protection Agency). 1974. Information on Levels of Environmental Noise Requisite to Protect Public Health and Welfare with an Adequate Margin of Safety. March.
- Veneklasen Associates. 2005. Antelope Transmission Project Segment 1. Preliminary Environmental Study.

#### **Public Services**

- CDF (California Department of Forestry and Fire Protection). 2005. California Department of Forestry and Fire Protection. [online]: http://www.fire.ca.gov/php/about\_content/downloads/Glance.pdf. Accessed August 25.
- City of Palmdale, 2006. "K-12 Education." [online] http://www.cityofpalmdale.org/community/education.html. Accessed June 19.
- LACFD (Los Angeles County Fire Department). 2005. Los Angeles County Fire Department. [online]: http://www.lacofd.org/faw.html. Accessed August 10.
- LACSD (Los Angeles County Sheriff's Department). 2006. "Palmdale Station." [online]
  http://www.lasd.org/stations/for1/palmdale/index.html. Accessed June 19.

  \_\_\_\_\_\_. 2005a. Lancaster Station. [online]: http://www.lasd.org stations/for1/lancaster/index.html.
  Accessed August 11.

  \_\_\_\_\_\_. 2005b. Santa Clarita Valley Station. [online]: http://www.lasd.org stations/for1/scv/index.html.
  Accessed August 11.

  \_\_\_\_\_. 2005c. Field Operations Region I. [online]: http://www.lasd.org stations/divisions/for1/index.html. Accessed August 11.
- SCE (Southern California Edison). 2004. Proponent's Environmental Assessment for the Antelope Transmission Project, Segment 1. December 9.
- USDA Forest Service. 2006. "California Mobilization Guide" Personal communication via telephone between Southern Operations Intelligence Office, ANF Fire Chief Officer and Scott Debauche, Aspen Environmental Group. June 5.

#### **Socioeconomics**

- CEC (California Energy Commission). 1992. Analysis of Property Value Impacts of the Crockett Cogeneration Project, Appendix X, Crockett Cogeneration Project.
- EDD (Employment Development Department). 2005. Employment Development Department Labor Market [online]: http://www.calmis.cahwnet.gov/htmlfile/county.htm. Accessed November.
- Kinnard-Dickey (Kinnard, Jr., W.N. and S.A. Dickey). 1995. A Primer on Proximity Impact Research: Residential Property Values Near High-Voltage Transmission Lines. Real Estate Issues 20 (1):23-29. April.
- SCAG (Southern California Association of Governments). 2002. SCAG RCPG [online]: http://rtmisweb.scag.ca.gov/data\_gis/. Accessed November 2005.
- U.S. Census (United States Census Bureau). 2002. Los Angeles County, CA, Table 1 Selected Statistics by Economic Sector: 2002 [on-line]:

Final EIR/EIS G-19 December 2006

http://factfinder.census.gov/servlet/GQRTable?_bm=y&-ds_name=EC0200A1&-geo_id= 05000US06037⟨=en. Accessed November 2005.
2000. Year 2000 U.S. Census Lookup [online]: http://factfinder.census.gov/home/saff/main.html?_lang=en Accessed November 2005.
US Forest Service. 2005. Forest Service Handbook 1909.17 - Economic and Social Analysis Handbook November.
Traffic and Transportation
Amtrak. 2005. [online]: http://www.amtrak.com/servlet/ContentServer?pagename=Amtrak/HomePage Accessed September 9.
AVTA (Antelope Valley Transit Authority). 2005. Antelope Valley Transit Authority. [online]: http://www.avta.com/. Accessed September 9.
Caltrans (California Department of Transportation). 2005a. Traffic and Vehicle Data Systems Unit. [online]: http://www.dot.ca.gov/hq/traffops/saferesr/trafdata/index.htm. Accessed September 13.
2005b. Letter from Cheryl J. Powell, CEQA Program Manager for Caltrans District 7, to John Boccio of the CPUC and Marian Kadota of the USDA Forest Service. July 21.
GA News (General Aviation News). 2005. [online]: http://www.generalaviationnews.com. Accessed September 12.
Lancaster. 2005. Personal communication between Alan Perkins, City of Lancaster Senior Traffic Engineering Technician, and Matt Fagundes of Aspen Environmental Group on September 8.
Los Angeles County. 2006. Personal communication via phone call between Patrick Arakawa, Los Angeles County Public Works, Traffic Counts, and Jason Ricks of Aspen Environmental Group on June 6.
2006a. Personal communication between Larry Spencer, Los Angeles County Public Works, Traffic Counts, and Matt Fagundes of Aspen Environmental Group on March 1.
2005a. Personal communication between Larry Spencer, Los Angeles County Public Works, Traffic Counts, and Matt Fagundes of Aspen Environmental Group on September 13.
2005b. Transit Rider Los Angeles County. [online]: http://www.transit-rider.com/ca.losangeles/metrolink.cfm?id=antelopevalley. Accessed September 9.
Santa Clarita. 2006. Personal communication via phone call between Harry Corder, Santa Clarita Public Works, Traffic Section, and Jason Ricks of Aspen Environmental Group on June 21.
2006. Personal communication via phone call between Debbie Porter, Santa Clarita Public Works, Traffic Section, and Jason Ricks of Aspen Environmental Group on June 6.
2005a. Personal communication between Erven Jaramilla, City of Santa Clarita Public Works, and Matt Fagundes of Aspen Environmental Group on September 8.
2005b. Personal communication between Harry Corder, City of Santa Clarita Public Works, and Matt Fagundes of Aspen Environmental Group on November 29.

- \_\_\_\_\_. 2005c. Transportation and Engineering Services, Traffic Engineering Division. *Traffic Flow Map (Average Daily Traffic County-Year 2000)*. [online]: http://www.santa-clarita.com/cityhall/pw/traffic/adt/adt big.pdf. Accessed September 9.
- SCE (Southern California Edison). 2004. Proponent's Environmental Assessment for the Antelope Transmission Project, Segment 1. December 9.
- SCT (Santa Clarita Transit). 2005. System Map. [online]: http://www.santa-clarita.com/cityhall/admin/transit/map.asp. Accessed September 9.
- USDA (U.S. Department of Agricultural Forest Service). 2005. Personal communication between Alan Adler, Forest Service Road Engineer, and Matt Fagundes of Aspen Environmental Group on September 20.
- WJF (General William J. Fox Airfield). 2005. WJF Information. [online]: http://www.foxairfield.com/information.htm. Accessed September 12.

## **Utilities and Service Systems**

- AVEK (Antelope Valley-East Kern Water Agency). 2005. "2005 Urban Water Management Plan." [online] http://www.avek.org/avek2005uwmp.pdf. Accessed June 5, 2006.
- CIWMB (California Integrated Waste Management Board). 2005. [online]: http://www.ciwmb.ca.gov/. Accessed August 2005.
- CDWR (California Department of Water Resources). 2005. California Water Plan Update 2005

  Volume 3 Regional Reports Public Review Draft Chapter 5. South Coast Hydrologic Region.

  [online]:

  http://www.water.ca.gov/nav.cfm?topic=Water\_Use\_and\_Planning&subtopic=California\_Water Plan. Accessed September 9.
- City of Santa Clarita. 2005. [online]: www.santa-clarita.com/. Accessed July 14.
- CLWA (Castaic Lake Water Association). 2005.. "Santa Clarita Valley Water Report." [online] http://www.clwa.org/about/pdfs/2005%20Santa%20Clarita%20Valley%20Water%20Report.pdf . Accessed June 5, 2006.
- DWR (Department of Water Resources). 2004. "Water Contractors." [online] http://www.publicaffairs.water.ca.gov/swp/pdf/contractors.pdf. Accessed June 5, 2006.
- LADWP (Los Angeles Department of Water and Power). 2005a. "Final Year 2000 Urban Water Management Plan." [online]: http://www.ladwp.com. Accessed August 29.
- \_\_\_\_\_. 2005b. "DRAFT Year 2005 Urban Water Management Plan." [online]: http://www.ladwp.com. Accessed August 29.
- Los Angeles County Department of Public Works. 2005. Utility Resources for Los Angeles County. [online]: http://ladpw.org/epd/solidwaste/main.cfm. Accessed July 14.
- \_\_\_\_\_. 2006. "2005 Integrated Urban Water Management Plan for Antelope Valley." [online] http://ladpw.org/WWD/WaterworksDists/final IUWMP.pdf. Accessed June 5.
- Los Angeles County Sanitation Districts. 2005. Landfill information website [online]: http://www.lacsd.org/swaste/Facilities/OpenFacilities.htm. Accessed July 14.

Final EIR/EIS G-21 December 2006

- MWD (Metropolitan Water District of Southern California). 2006. "Regional Urban Water Management Plan." [online] http://www.mwdh2o.com/mwdh2o/pdf/ywater/RUWMP 2005.pdf. Accessed June 5. . 2005. [online]: http://www.mwdh2o.com/. Accessed August. . 2003. Metropolitan Water District of Southern California. "Groundwater Projects." [online] http://www.mwdh2o.com/mwdh2o/pdf/ywater/MWD GWProjects Sum Table.pdf. Accessed June 5, 2006. PWD (Palmdale Water District). 2006. "Groundwater." [online] http://www.palmdalewater.org/YW/WS/ws ground.html. Accessed June 5, 2006. . 2005. "2005 Urban Water Management Plan." [online] http://www.palmdalewater.org/IS/RP/PDF/2005 UWMP.pdf. Accessed June 5, 2006. SCE (Southern California Edison). 2004. Proponent's Environmental Assessment for the Antelope
- Transmission Project, Segment 1. December 9.
- State of California. 2006. Section 1, Chapter 3.1 "Protection of Underground Infrastructure," Article 2 of California Government Code 4216-4216.9.
- USDA (United States Department of Agriculture Forest Service Pacific Southwest Region). 2004. Draft Environmental Impact Statement for Revised Land Management Plans: Angeles National Forest, Cleveland National Forest, Los Padres National Forest, San Bernardino National Forest. May 2004. [online]: http://www.fs.fed.us/r5/scfpr/documents/deis2.pdf. Accessed September 14, 2005.

#### Visual Resources

- Code of Federal Regulations, Title 14--Aeronautics and Space, Chapter I Federal Aviation Administration, Department of Transportation, Part 77 – Objects Affecting Navigable Airspace, § 77.23 Standards for determining obstructions. (01–01–04 Edition)
- County of Los Angeles. 1990. Santa Clarita Valley Area Plan, Community Design Element. Adopted by the Board of Supervisors, February 16, 1984 and updated December 6, 1990.
- . 1986. Antelope Valley Areawide General Plan. Adopted by the Board of Supervisors, 1986.
- . 1974. Scenic Highways Element of the General Plan. Adopted by the Board of Supervisors, Resolution 1974.
- City of Lancaster. 1994. General Plan, Part II, A Plan for the Natural Environment. October 3, 1994.
- City of Palmdale, California. 1993. General Plan, Environmental Resources Element, Part G, Scenic Roadway Designations. January 25, 1993.
- Dawson, M. 2005. "Protecting the PCT Experience." PCT Communicator. Volume 17, No. 2. April 2005.
- Foote, Jim. 2006. Personal Communication from Jim Foote of Bureau of Land Management (BLM), to Lee Anderson of Aspen Environmental Group, February 2006.

- Nelson, Susan. 2005. Personal Communication via email from Susan Nelson of SCE, to Negar Vahidi of Aspen Environmental Group, September 2005.
- SCE (Southern California Edison). 2004. Proponent's Environmental Assessment for the Antelope Transmission Project, Segment 1. December 9.
- USDA (United States Department of Agriculture). 2005a. Angeles National Forest Strategy, Land Management Plan, Part 2, pages 58-59. September.
  \_\_\_\_\_\_. 2005b. Angeles National Forest Strategy, Land Management Plan, Part 2, pages 65-66. September.
  \_\_\_\_\_\_. Forest Service. 1995. Landscape Aesthetics, A Handbook for Scenery Management. Agriculture Handbook No. 701.
  \_\_\_\_\_. 1973a. Forest Service. National Forest Landscape Management, Volume 2, Chapter 1, The Visual Management System. Agriculture Handbook No. 462.

. 1973b. Forest Service. National Forest Landscape Management, Volume 2, Chapter 2, Utilities.

USDI, Bureau of Land Management. 1986. Manual Handbook 8410-1 Visual Resource Inventory.

## **Indirect Effects of the PdV Wind Energy Project**

Agriculture Handbook No. 478.

#### **Project Description**

- Denney, Scott. 2006. Personal communication via email from Scott Denney, Supervising Planner, Kern County, to Aubrey Mescher of Aspen Environmental Group. June 7.
- DWIA (Danish Wind Industry Association). 2003. "Guided Tour on Wind Energy." [online]: http://www.windpower.org/composite-85.htm. Accessed May 25, 2006.
- PPS (Power Partners Southwest, LLC). 2005. "PdV Wind Energy Project: Kern County Planning Department, Revised Application for Zone Change". Submitted to: Kern County Planning Department. December.

#### Air Quality

- E&E (Ecology and Environment, Inc.). 2005. "Draft Environmental Impact Report: Shiloh I Wind Plant Project." January.
- KCAPCD (Kern County Air Pollution Control District). 1999. Guidelines for Implementation of the California Environmental Quality Act (CEQA) of 1970. As amended July 1.
- \_\_\_\_\_. 2003. Ozone Attainment Demonstration, Maintenance Plan, and Redesignation Request. Eastern Kern County Federal Planning Area. Amended May 1, 2003.

#### **Biological Resources**

- Balow, J. 2005. FPL Energy veto stymies bat study, group says. Charleston Gazette, Charleston, West Virginia. 8 June.
- CDFG (California Department of Fish and Game). 2005. Special Animals List. California Natural Diversity Data Base (CNDDB). The Resources Agency, Sacramento, CA. 45 p.

Final EIR/EIS G-23 December 2006

- GAO (U.S. Government Accounting Office). 2005. Wind Power: Impacts on wildlife and government responsibilities for regulating development and protecting wildlife. Report to Congressional Requestors. GAO-05-906. Washington, D.C. September. 64 pp.
- Herschler, R. 1995. New freshwater snails of the genus Pyrgulopsis (Rissooidea:Hydrobiidae) from California. The Veliger 38(4):343-373.
- Johnson, G.D. 2005. A review of bat impacts at wind farms in the United States. Wind Energy and Birds/Bats Workshop Proceedings. www.osti.gov/bridge/servlets 7 pp.
- \_\_\_, M.K Perlik, W.P. Erickson, and M.D. Strickland. 2003. Bat activity, composition, and collision mortality at a large wind plant in Minnesota. www.bioone.org/bat collisions/ Abstract.
- Kunz, T.H. 2005. Wind power: Bats and wind turbines. Wind Energy and Birds/Bats Workshop Proceedings. www.osti.gov/bridge/servlets 12 pp.
- Millikin, R. 2005. "Assessing the risks of wind energy project on airborne wildlife." A presentation to the Sacramento State Office of the California Department of Fish and Game, 27 July 2005. 15 p.
- Roth, B. and F.G. Hochberg. 1988. A new species of Helminthoglypta (Coyote) (Gastropoda: Pulmonata) from the Tehachapi Mountains, California. The Veliger 31(3,4):258-261.
- \_\_\_\_\_. 1992. Two new species of Helminthoglypta (Gastropoda: Pulmonata) from southern California, with comments on the Subgenus Charodotes Pilsbry. The Veliger 35(4):338-346.
- Thelander, C.G., K.S. Smallwood, and L. Rugge. 2003. Bird risk behaviors and fatalities at the Altamont Pass Wind Resource Area, period of performance: March 1998-December 2000. NREL/SR-500-33829.
- Whitford Ltd., J. 2005. An investigation of a new monitoring technology for birds and bats developed by EchoTrack, Inc. Prep. for Suncor Energy Projects, Inc., Vision Quest Windelectric, Canadian Hydro Developers, Inc., Enbridge, Inc., and Canadian Dept. of Natural Resources, Ontario, Canada. 20 p.

#### **Cultural Resources**

- Blackburn, Thomas C. and Lowell J. Bean. 1978. "Kitanemuk." In: Handbook of North American Indians. Volume 8. Edited by R.F. Heizer. Pp. 564-569. Washington D.C.: Smithsonian Institution.
- Fowler, Catherine S. 1972. "Some Ecological Clues to Pro-Numic Homelands." In: Great Basin Cultural Ecology: A Symposium. Edited by Don D. Fowler. Pp. 105-121. Reno: University of Nevada Desert Research Institute Publications in the Social Sciences 8.
- Macko, Michael E., Jeanne D. Binning, David D. Earle, and Paul E. Langenwalter. 1993. National Register Eligibility Determinations for Historic Resources Along the Proposed AT&T Lightguide System, Victorville to Bakersfield, California. Prepared by Macko Archaeological Consulting, Huntington Beach. Prepared for Lilburn Corporation, San Bernardino. Report No. KE-00633 on file at the Southern San Joaquin Valley Archaeological Information Center, California State University, Bakersfield.
- Moratto, Michael J. 1984. California Archaeology. Academic Press, Orlando.

- Sutton, Mark Q. 1980. "Some Aspects of Kitanemuk Prehistory." Journal of California and Great Basin Anthropology 2(2):214-225.
- Sutton, Mark Q and G. D. Everson. 1992. "Archaeological Investigations at the Oak Creek Canyon Site." Pacific Coast Archaeological Society Quarterly 28(1):43-66.
- Warren, Claude N. and Robert H. Crabtree. 1986. "Prehistory of the Southwestern Area." In: Handbook of North American Indians. Volume 11. Edited by Warren L. d'Azevedo. Pp. 183-193. Washington D.C.: Smithsonian Institution.
- Zigmond, Maurice. 1986. "Kawaiisu." In: Handbook of North American Indians. Volume 11. Edited by Warren L. d'Azevedo. Pp. 398-411. Washington D.C.: Smithsonian Institution.

#### **Public Health and Safety**

PPS (Power Partners Southwest, LLC). 2005. PdV Wind Energy Project Kern County Planning Department Revised Application for Zone Change. December.

#### **Hydrology and Water Quality**

- DWR (Department of Water Resources). 2003. Tulare Lake Hydrologic Region. California's Groundwater Bulletin 118, Updated 2003. [online]: http://www.dpla2.water.ca.gov/publications/groundwater/bulletin118/Bulletin118\_7-TL.pdf. Accessed March 21, 2006.
- FEMA (Federal Emergency Management Agency). 2005. [online]: http://www.fema.gov. Accessed October 10.
- Kern County. 2006a. "Engineering and Survey Services Department: Best Management Practices". [online]: http://www.co.kern.ca.us/bid/pdfs/swppp1-bmp.pdf. Accessed March 23.
- . 2006b. Kern County General Plan. Approved June 15, 2004. [online]: http://www.co.kern.ca.us/planning/pdfs/kcgp/KCGP.pdf. Accessed March 23.
- \_\_\_\_\_. 2006c. Regional hydrology retrieved from the Kern County GIS mapping program. [online]: http://www.co.kern.ca.us/gis/mapping disclaimer.asp. Accessed March 23.
- PPS (Power Partners Southwest, LLC). 2005. "PdV Wind Energy Project: Kern County Planning Department, Revised Application for Zone Change". Submitted to: Kern County Planning Department. December.

#### **Land Use and Public Recreation**

- CA State Parks (California State Parks). 2005. Adventure No. 10: Antelope Valley California Poppy Reserve, State Reserve. http://www.parks.ca.gov/default.asp?page\_id=627. Accessed August 26.
- Global Security (GlobalSecurity.org). 2006. Edwards AFB, California. http://www.globalsecurity.org/military/facility/edwards.htm. January 21.
- Kelley, Daryl. 2005. "Trust May Buy Tejon Land." Los Angeles Times. http://www.biologicaldiversity.org/swcbd/Programs/sprawl/tejon/LA\_Times\_5-24-05.pdf. May 24

Final EIR/EIS G-25 December 2006

- Kern County. 2004. Kern County General Plan. http://www.co.kern.ca.us/planning/pdfs/kcgp/KCGP.pdf. Approved June 15.
- PCT (Pacific Crest National Scenic Trail). 2005. Pacific Crest Trail, National Scenic Trail: Official Map and Guide. Received copy July 12.
- PPS (Power Partners Southwest, LLC). 2005. PdV Wind Energy Project Kern County Planning Department Revised Application for Zone Change. December.
- Tejon Ranch. 2006a. Pacific Crest Trail: Preserving and Protecting.

  http://www.tejonranch.com/news/trpreserve.asp?id=4. Accessed March 24.

  2006b. About Us. http://www.tejonranch.com/about/about us.asp. Accessed March 24.
- Willow Springs (Willow Springs International Motorsports Park). 2006. Media Information: Background and History. http://www.willowspringsraceway.com/mediainformation/mediainformation.asp. Accessed March 24.

#### Noise

Google. 2006. Google Maps. Accessed online (http://maps.google.com/), March 30.

Kern County, 2004. Kern County General Plan. Approved June 14. Noise Element.

- PPS (Power Partners Southwest, LLC). 2005. PdV Wind Energy Project Kern County Planning Department Revised Application for Zone Change. December.
- Solano County. 2005. Final and Draft EIR Shiloh I Wind Plant Project website: http://www.shiloheir.ene.com. Solano County Department of Resource Management. Solano County, California.

#### **Public Services**

- Kern County Fire Department. 2006. Kern County Fire Department Operations. [online] http://www.co.kern.ca.us/fire/ops/frame.htm. Accessed March 13.
- Kern County School Superintendent. 2006. 2005-06 Pocket Facts. [online] http://wwwstatic.kern.org/gems/News/pckfcts05.pdf. Accessed March 13.
- Kern County Sheriff Department. 2006. Kern County Sheriff. [online] http://www.co.kern.ca.us/sheriff/. Accessed March 13.
- U.S. Census (United States Census Bureau). 2000. Year 2000 U.S. Census Lookup [online]: http://factfinder.census.gov/home/ saff/main.html? lang=en Accessed November 2005.

#### **Traffic and Transportation**

- Caltrans (California Department of Transportation). 2006. Accessed the Traffic and Vehicle Data Systems Unit website (http://www.dot.ca.gov/hq/traffops/saferesr/trafdata/index.htm) on March 23.
- Kern County. 2006. Existing Traffic Volumes on Kern County's Select and Minor Road System.

  Obtained from the County of Kern Roads Department website (http://www.co.kern.ca.us/roads/) on March 23.

. 2004. Kern County General Plan. Approved June 14. Circulation Element.

PPS (Power Partners Southwest, LLC). 2005. PdV Wind Energy Project Kern County Planning Department Revised Application for Zone Change. December.

## **Appendix 8: Draft EIR/EIS Comments and Responses**

RW Beck. 2006. Personal communication between Aspen Environmental Group and Chuck Williams of RW Beck.

Final EIR/EIS G-27 December 2006

## **G.2** Organizations and Persons Consulted

State CEQA Guidelines (Section 15129) states that an "EIR shall identify all federal, state, or local agencies, other organizations, and private individuals consulted in preparing the draft EIR". Table G-1 provides a listing of those persons consulted as part of the preparation of this EIR/EIS.

Name	Title	Organization
Introduction		<u> </u>
Thomas Burhenn	Manager, Regulatory Operations	Southern California Edison
Susan Nelson	Project Manager	Southern California Edison
Charles Adamson	Project Manager	Southern California Edison
Jorge Chacon	Senior Power Systems Planner	Southern California Edison
Description of Proposed	Project/Action and Alternatives	
Susan Nelson	Project Manager	Southern California Edison
Charles Adamson	Project Manager	Southern California Edison
Jorge Chacon	Senior Power Systems Planner	Southern California Edison
Roman Vasquez	PE, Transmission Engineer	Southern California Edison
Jerry Amalfitano	Manager, Transmission – Civil/Structural Engineering	Southern California Edison
Tracey Alsobrook	Biologist	Southern California Edison
Kai Luoma	Senior Planner	City of Santa Clarita Planning Department
Susan Koleda	Assistant Planner	City of Palmdale
Hsiao-Ching Chen	Planner	Los Angeles County Regional Planning
Air Quality		
Steve Smith	Program Supervisor	SCAQMD
David Wampler	Engineer	USEPA, Region 9
Tom Coda	Program Coordinator	USEPA, RTP
Biological Resources		
Rick Farris	Section 7 Coordinator	USFWS Ventura Field Office
Carl Benz	Assistant Field Supervisor for South Santa Barbara, Ventura, and Los Angles Counties	USFWS Ventura Field Office
Creek Clayton	Senior Biologist/Fire Ecologist	USFWS Ventura Field Office
Chris Dellith	Senior Biologist	USFWS Ventura Field Office
Kirk Waln	GIS Specialist	USFWS Ventura Field Office
Teresa Sue	Wildlife Biologist	USDA FS; ANF Santa Clara Mojave Rivers Rangers District Office
Janet Nickerman	Botanist	USDA FS; ANF Supervisor's Office
Ann Berkeley	Wildlife Biologist	USDA FS; ANF Supervisor's Office
Cultural Resources		
Tracey Alsobrook	Biologist	Southern California Edison
Grace Cochem	Resident	Cochem Ranch, Lancaster, California
Fire Safety		·
John Thomas	Forest Fuels Officer	USDA Forest Service Santa Clara/Mojave Rivers Ranger District
Mark Derosier	Fire Prevention Bureau Captain	California Department of Forestry and Fire Protection

Name	Title	Organization
Land Use and Public Recre	eation	<u> </u>
Patrick Hennessy	Research Analyst	California Department of Conservation, Division of Land Resource Protection
James Nordstrom	Research Analyst	California Department of Conservation, Division of Land Resource Protection
Mark Herwick	Planner	County of Los Angeles Department of Regional Planning
<b>Traffic and Transportation</b>		
Cheryl J. Powell	CEQA Program Manager	California Department of Transportation, District 7
Alan Perkins	Senior Traffic Engineering Technician	City of Lancaster
Larry Spencer	Traffic Counts	Los Angeles County Public Works
Erven Jaramilla	Engineer	City of Santa Clarita Public Works
Harry Corder	Engineer	City of Santa Clarita Public Works
Alan Adler	Engineer	Forest Service Road
Visual Resources		
Jody Noiron	Forest Supervisor	Angeles National Forest
Cid Morgan	District Ranger	Angeles National Forest
Rich Borden	Lands Forester	Angeles National Forest
Jose O Henriquez-Santos	Landscape Architect	Angeles National Forest
Rudy Retamoza	Landscape Architect	Angeles National Forest
Cliff Johnson	Lands Surveyor	Angeles National Forest
Jerry Mosier	Architect	Forest Service Landscape Architects
Marian Kadota	Adaptive Management Services Enterprise Team Forest Service	US Forest Service
Jim Foote	Outdoor Recreation Planner	Bureau of Land Management
Jean Gorecki	Member	Pacific Crest Trail Association
Susan Nelson	Project Manager	Southern California Edison
Charles Adamson	Project Manager	Southern California Edison
Roman Vasquez	PE, Transmission Engineer	Southern California Edison
Tracey Alsobrook	Biologist	Southern California Edison